Introduction WA Health System

WACHS is the largest country health system in Australia and one of the biggest in the world, providing health services to a 531,000 people, including over 57,000 Aboriginal people, over a 2.5 million square

Metropolitan Services

WA Health is divided into the WA Country Health Service and four Health Service Providers (HSPs) covering the Perth metropolitan area - three Adult services and a specialist Child and Adolescent service:

- North Metropolitan Health Service (NMHS)
- South Metropolitan Health Service (SMHS)
- East Metropolitan Health Service (EMHS)
- Child and Adolescent Health Service (CAHS)

Government of Western Australia WA Country Health Service

WA Country Health Service (WACHS)

WACHS is a network of health facilities across 7 regions including regional hospitals, district hospitals, nursing posts and community health centers. We provide all health services outside Perth, across an area of more than 2.5 million square kilometres, from Kalumburu in the Kimberley to Albany in the Great Southern.



WACHS Services

- Emergency and hospital services
- Population, public and primary healthcare
- Aboriginal health services
- Mental health services
- Drug and alcohol services
- Child, community and school healthcare
- Telehealth services
- Residential and community aged care services





Our Regions WACHS Regions & Towns

• **Kimberley** (MM 6-7, 423,517 km²)

Towns: Broome, Kununurra, Derby, Halls Creek & Fitzroy Crossing **Population:** 38,801 (approximately half identify as Aboriginal, more than 30 language groups in over 200 indigenous communities)

• **Pilbara** (MM 6-7, 507,896 km²)

Towns: Karratha, Port Hedland, Newman & Tom Price **Population:** 59,552 (15% identify as Aboriginal) + FIFO population.

• Goldfields (MM 6-7, 771,276 km²)

Towns: Kalgoorlie, Leonora, Laverton, Norseman & Esperance **Population:** 55,000 (10% identify as Aboriginal) + FIFO population

• Midwest (MM 3-7, 600,000 km²)

Towns: Geraldton, Dongara, Meekatharra, Carnarvon & Exmouth **Population:** 63,650 (10% identify as Aboriginal)

• Wheatbelt (MM 4-7, 154,862 km²)

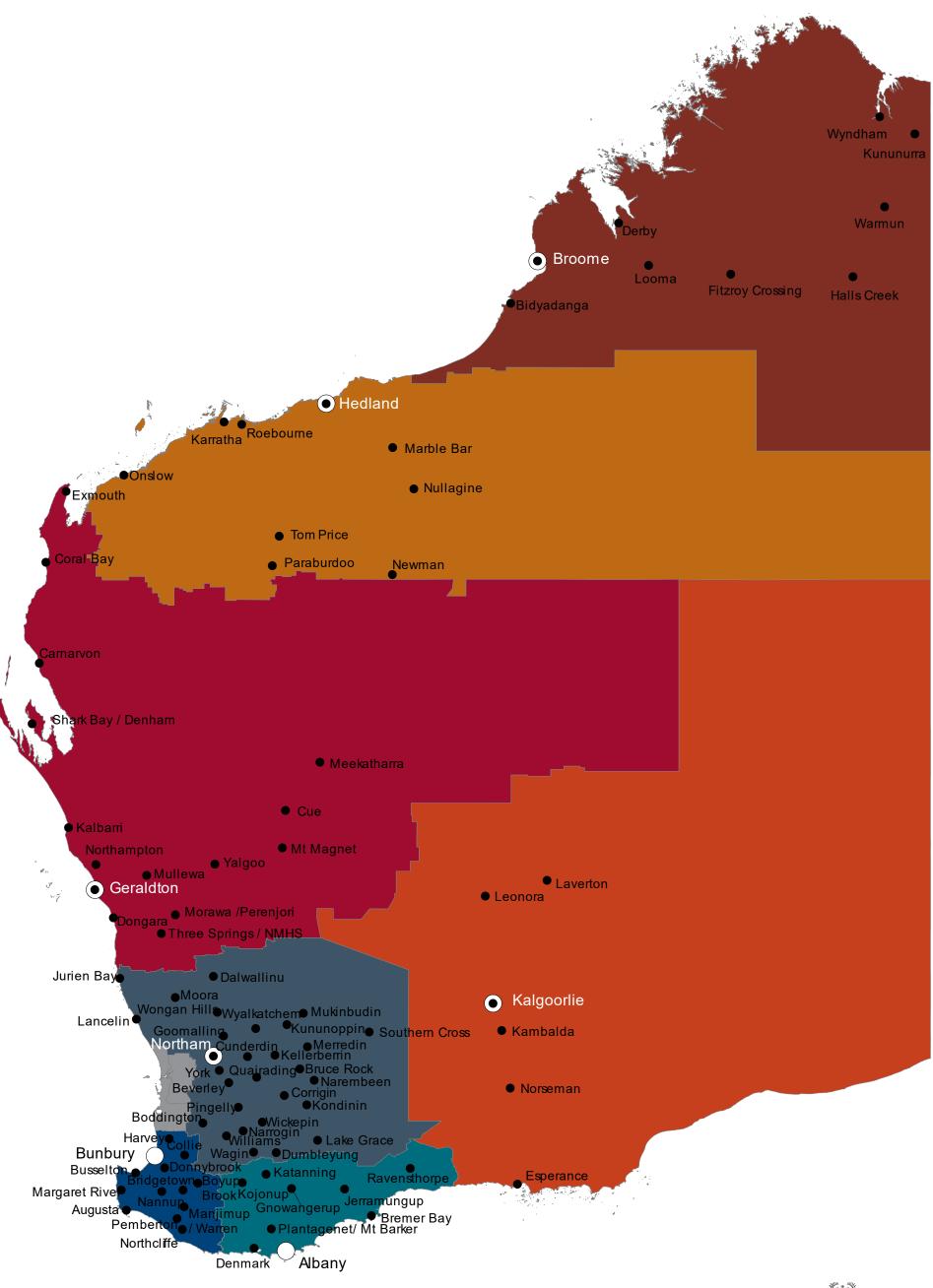
Towns: Northam, Narrogin, Merredin, Moora & Jurien Bay **Population:** 76,394 (6% identify as Aboriginal)

• **South West** (MM 2-6, 23,000 km²)

Towns: Bunbury, Collie, Busselton, Manjimup & Margaret River **Population:** 177,300 (2.3% identify as Aboriginal)

• **Great Southern** (MM 3-7, 39,007 km²)

Towns: Albany, Katanning, Denmark, Kojonup & Gnowangerup Population: 60,000 (3.6% identify as Aboriginal)









Perth **Command Centre**

Rapidly changing technology has created new opportunities to drastically improve health care and access to specialists, particularly in country WA where vast distances, smaller populations and diverse community needs create unique challenges for health care provision.

WACHS has a strong history of developing innovative technology solutions and investing in world-class telehealth services to enhance access to high quality health care for country people.

The WACHS Command Centre is a true innovation in country healthcare. Building on the success of the award-winning Emergency Telehealth Service, the WACHS Command Centre brings together new and existing services in a 24/7 'virtual' clinical hub.

Using videoconferencing and high-tech information technologies, the WACHS Command Centre is expanding the range of timely specialist advice and support currently available to front-line clinicians caring for country patients.

The WACHS Command Centre delivers a digitally enabled, flexible and dedicated specialist clinical workforce available to every WACHS facility in real-time, supporting local clinicians, improving outcomes for patients and keeping care closer to home.













Emergency Telehealth Service

Supports WA's country doctors and nurses caring for patients by providing 24/7 access to specialist emergency clinicians by videoconference.



Inpatient Telehealth Service

Provides virtual ward rounds to patients admitted to our country hospitals when the local GP is unavailable.



Mental Health Emergency **Telehealth Service**

Provides WA country doctors and nurses with access to specialist mental health nurses and psychiatrists, to assist in caring for people presenting to our hospitals and nursing posts.





Acute Specialist Telehealth Service

Provides country clinicians and their patients with access to a range of specialists using threeway videoconferencing facilities.



Acute Patient Transfer Coordination

A coordination centre that oversees safe, timely and efficient patient transfer to and from regional and metropolitan hospitals for admitted country patients.



Advanced Patient Monitoring System

A monitoring centre that uses advanced technologies and realtime information to support doctors and nurses in detecting and responding to unwell patients in country hospitals and nursing posts.



Command Centre Mental Health Telehealth

The Mental Health Emergency Telehealth Service (MHETS) provides WA country doctors and nurses with access to specialist mental health nurses and psychiatrists, to assist in caring for people presenting to our hospitals and nursing posts.

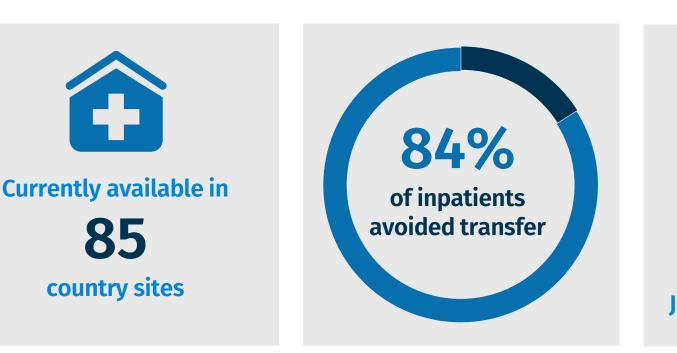
Our team includes Clinical Nurse Consultants (all Authorised Mental Health Practitioners) rostered and on-call Psychiatrist/Senior Medical Practitioners (Psychiatry) and a Nurse Educator.

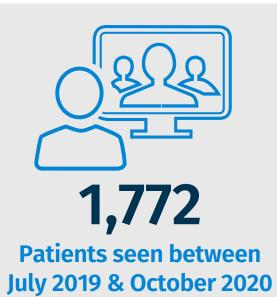
What we provide to regional emergency departments:


- Mental health assessments and care planning for all age groups
- Support when patients present with behavioural disturbance or intoxication
- Advice on the application of the Mental Health Act
- Support for patients requiring admission to an Acute Psychiatric Unit
- Medication advice
- Education and training

85

country sites









Telehealth

Mental Health Emergency Telehealth Service

Available at 85 country sites (WACHS & AMS)

Consultant Psychiatrist FTE	2
Registrars/SMP FTE	2
Nursing Staff FTE	12.5
Allied Health FTE	1







Command Centre MHETS Locations

Goldfields

- 1. Esperance
- 2. Kalgoorlie
- 3. Kambalda
- 4. Laverton
- 5. Leonora
- 6. Norseman

Great Southern

- 7. Bremer Bay 8. Denmark
- 9. Gnowangerup
- 10. Jerramungup
- 11. Katanning
- 12. Kojonup
- 13. Plantagenet / Mt Barker
- 14. Ravensthorpe

Kimberley

- 15. Bidyadanga (AMS)
- 16. Broome
- 17. Derby
- 18. Fitzroy Crossing
- 19. Halls Creek
- 20. Kununurra
- 21. Wyndham

Midwest

- 22. Carnarvon
- 23. Coral Bay
- 24. Cue
- 25. Dongara
- 26. Exmouth
- 27. Geraldton

- 28. Kalbarri
- 29. Meekatharra
- 30. Morawa
- 31. Mt Magnet
- 32. Mullewa
- 33. Northampton
- 34. Shark Bay / Denham
- 35. Three Springs
- 36. Yalgoo

Pilbara

37. Hedland38. Karratha39. Marble Bar40. Newman

- 41. Nullagine
- 42. Onslow
- 43. Paraburdoo
- 44. Roebourne
- 45. Tom Price

South West

46. Augusta
47. Boyup Brook
48. Bridgetown
49. Busselton
50. Collie
51. Donnybrook
52. Harvey

- 53. Margaret River
- 54. Nannup
- 55. Northcliffe
- 56. Pemberton
- 57. Warren / Manjimup

Wheatbelt

58. Beverley 59. Boddington 60. Bruce Rock 61. Corrigin 62. Cunderdin 63. Dalwallinu 64. Dumbleyung 65. Goomalling 66. Jurien Bay 67. Kellerberrin 68. Kondinin 69. Kununoppin 70. Lake Grace 71. Lancelin 72. Merredin 73. Moora 74. Mukinbudin 75. Narembeen 76. Narrogin 77. Northam 78. Pingelly 79. Quairading 80. Southern Cross 81. Wagin 82. Williams 83. Wongan Hills 84. Wyalkatchem 85. York



